

India Meteorological Department (Ministry of Earth Sciences)

BULLETIN NO. 42 (ARB/01/2023)

TIME OF ISSUE:1445HOURS IST

DATED: 11.06.2023

FROM: INDIA METEOROLOGICAL DEPARTMENT (FAX NO. 24643965/24699216/24623220)

TO: CONTROL ROOM, NDM, MINISTRY OF HOME AFFAIRS (FAX.NO. 23093750) CONTROL ROOM NDMA (FAX.NO. 26701729) CABINET SECRETARIAT (FAX.NO.23012284, 23018638) PS TO HON'BLE MINISTER FOR S & T AND EARTH SCIENCES (FAX NO.23316745) SECRETARY, MOES (FAX NO. 24629777) H.Q. (INTEGRATED DEFENCE STAFF AND CDS) (FAX NO. 23005137/23005147) **DIRECTOR GENERAL. DOORDARSHAN (23385843)** DIRECTOR GENERAL, AIR (23421105, 23421219) PIB MOES (FAX NO. 23389042) UNI (FAX NO. 23355841) D.G. NATIONAL DISASTER RESPONSE FORCE (NDRF) (FAX NO. 26105912, 2436 3260) DIRECTOR, PUNCTUALITY, INDIAN RAILWAYS (FAX NO. 23388503) CHIEF SECRETARY, KERALA (FAX NO. 0471-2327176) ADMINISTRATOR, LAKSHADWEEP ISLANDS (FAX NO. 0413-262184) CHIEF SECRETARY, TAMILNADU (FAX NO. 044-25672304) CHIEF SECRETARY, GOA (FAX NO. 0832-2415201) CHIEF SECRETARY, KARNATAKA (FAX NO. 080-22258913) CHIEF SECRETARY, MAHARASHTRA (FAX NO. 022- 22028594) CHIEF SECRETARY, GUJARAT (FAX NO. 079-23250305) CHIEF SECRETARY, DAMAN & DIU (FAX NO. 0260-2230775) CHIEF SECRETARY, DADRA & NAGAR HAVELI (FAX NO. 0260-2645466)

Sub:Extremely Severe Cyclonic Storm "Biparjoy" (pronounced as "Biporjoy")over eastcentral Arabian Sea:Cyclone Alert for Saurashtra& Kutch Coasts (Yellow Message)

Theextremely severe cyclonic storm "Biparjoy" (pronounced as "Biporjoy") over eastcentral Arabian Sea moved northeastwards with a speed of 8kmph during past 6-hoursand lay centered at 1130 hours IST of today, the 11th June, 2023 over the same regionnear latitude 18.2°N and longitude 67.7°E, about 550 km west of Mumbai, 450 km south-southwest of Porbandar, 490 km south-southwest of Devbhumi Dwarka, 570 km south-southwest of Naliya and 750km south of Karachi (Pakistan).

It is very likely to move nearly northward till 14thmorning, then move northnortheastwards and cross Saurashtra& Kutch and adjoining Pakistan coasts between Mandvi (Gujarat) and Karachi (Pakistan) around noon of 15thJune as a very severe cyclonic storm with maximum sustained wind speed of 125-135 kmph gusting to 150 kmph.

Date/Time(IST)	Position	Maximum sustained surface	Category of cyclonic
	(Lat. ⁰ N/ long. ⁰ E)	wind speed (Kmph)	disturbance
11.06.23/1130	18.2/67.7	160-170 Gusting To 190	Extremely Severe Cyclonic Storm
11.06.23/1730	18.5/67.8	165-175 Gusting To 195	Extremely Severe Cyclonic Storm
11.06.23/2330	18.8/67.8	155-165 Gusting To 185	VerySevere Cyclonic Storm
12.06.23/0530	19.1/67.7	155-165 Gusting To 185	Very Severe Cyclonic Storm
12.06.23/1130	19.4/67.6	150-160 Gusting To 180	Very Severe Cyclonic Storm
12.06.23/2330	20.1/67.4	145-155 Gusting To 175	Very Severe Cyclonic Storm
13.06.23/1130	20.8/67.3	140-150 Gusting To 165	Very Severe Cyclonic Storm
13.06.23/2330	21.5/67.3	135-145 Gusting To 160	Very Severe Cyclonic Storm
14.06.23/1130	22.0/67.5	130-140 Gusting To 155	Very Severe Cyclonic Storm
14.06.23/2330	22.7/68.0	125-135 Gusting To 150	Very Severe Cyclonic Storm
15.06.23/1130	23.4/68.6	115-125Gusting To 140	Very Severe Cyclonic Storm
15.06.23/2330	24.0/69.3	55-65 Gusting To 75	Severe Cyclonic Storm
16.06.23/1130	24.6/70.1	40-50 Gusting to 60	Depression

Forecast track and intensity are given below:

(i) Heavy Rainfall warning for Gujarat (Kutch, Devbhumi Dwarka, Porbandar, Jamnagar, Rajkot, Junagarh and Morbi districts):

- Light to moderate rainfall at most places with heavy to very heavy rainfallat isolated places very likely over Kutch, Devbhumi Dwarka, Porbandar, Jamnagar, Rajkot, Junagarh and Morbi districts of Saurashtra& Kutch on 14thJune.
- The intensity of rainfall would increase with heavy to very heavy rainfall at a few places and extremely heavy falls at isolated places very likely over Kutch, Devbhumi Dwarka & Jamnagar and heavy to very heavy rainfall at a few places over Porbandar, Rajkot, Morbi & Junagarh districts of Gujarat on 15th June.
- Isolated heavy rainfall is very likely over remaining districts of Saurashtra and north Gujarat region on 15th June.

(ii) Wind warning:

11th June: Gale wind speed reaching 160-170 kmph gusting to 190 kmph is prevailing over eastcentral Arabian Sea. Squally wind speed reaching 40-50 kmph gusting to 60 kmph is likely over adjoining areas of westcentral Arabian Sea.

12thJune: Gale wind speed reaching 150-165 kmph gusting to 185 kmph is likely to prevail over northeast and adjoining eastcentral Arabian Sea. Squally wind speed reaching 40-50 kmph gusting to 60 kmph is likely over adjoining areas of westcentral Arabian Sea.

13th June: Gale wind speed reaching 145-155 kmph gusting to 170 kmph is likely to prevail over northeast Arabian Sea. Squally wind speed reaching 40-50 kmph gusting to 60 kmph is likely over adjoining areas of northwest & eastcentral Arabian Sea.

14th June:Gale wind speed reaching 135-145 kmph gusting to 160 kmph is likely to prevail over northeast Arabian Sea. Squally wind speed reaching 40-50 kmph gusting to 60 kmph is likely over adjoining areas of eastcentral Arabian Sea.

15th June:Gale wind speed reaching 125-135 kmph gusting to 150kmph is likely to prevail over northeast Arabian Sea and likely to decrease becoming 100-110 kmph gusting to 125 kmph from evening over the region. Squally wind speed reaching 40-50 kmph gusting to 60 kmph is likely over adjoining areas of eastcentral Arabian Sea.

Wind warning along & off Saurashtra& Kutch coasts (Kutch, Devbhumi Dwarka, Porbandar, Jamnagar, Rajkot, Junagarh and Morbi districts) including Gulf of Kutch:

- Squally wind speed reaching 40-50 kmph gusting to 60 kmph on 11th June, 45-55 kmph gusting to 65 kmph during 12th and becoming 50-60 kmph gusting to 70 kmph from13th to evening of 14th June.
- Gale wind speed reaching 65-75 kmph gusting to 85 kmph very likely to prevail from 14th June evening and becoming 120-130 kmph gusting to 145 kmph from 15th morning for subsequent 12 hours.
- Squally wind speed reaching 55-65 kmph gusting to 75 kmph very likely to prevail along & off remaining districts Saurashtra coast on 14th & 15th June.

(iii) Sea condition

11th June: Sea condition is likely to be phenomenal over eastcentral and rough over adjoining westcentral & northeast Arabian Sea.

12thJune: Sea condition is likely to be phenomenal over northeast and adjoining eastcentral Arabian Sea and rough over adjoining westcentral Arabian Sea.

13thJune: Sea condition is likely to be phenomenal over northeast and rough over adjoining northwest & eastcentral Arabian Sea

14th June:Sea condition is likely to be phenomenal over northeast Arabian Sea and rough to very rough sea condition is likely over adjoining areas of eastcentral Arabian Sea.

15th June:Sea condition is likely to be phenomenal to very high over northeast Arabian Sea and very rough to rough over adjoining eastcentral Arabian Sea till 15th June noon and improve thereafter.

Along & off Saurashtra& Kutch coasts:

Sea conditions likely to be rough to very rough till 14th evening and high to phenomenal thereafter till 15th June noon and improve thereafter.

(iv) Storm Surge Warning (Kutch, Devbhumi Dwarka, Porbandar, Jamnagarh and Morbi districts)

Storm surge of about 2 -3 m above the astronomical tide is likely to inundate the low lying areas of above districts during the time of landfall.

(v) Damage expected over Kutch, Devbhumi Dwarka, Porbandar, Jamnagar, Morbi & Junagarh & Rajkot districts of Gujarat on 15th June:

- Total destruction of thatched houses/ extensive damage to kutcha houses. Some damage to Pucca houses. Potential threat from flying objects.
- Bending/ uprooting of power and communication poles.
- Major damage to Kutcha and Pucca roads. Flooding of escape routes. Minor disruption of railways, overhead power lines and signalling systems.
- Widespread damage to standing crops, plantations, orchards, falling of green coconuts and tearing of palm fronds. Blowing down of bushy trees like mango.
- Small boats, country crafts may get detached from moorings.
- Visibility severely affected.

(vi) Fishermen Warning & Action Suggested (Kutch, Devbhumi Dwarka, Porbandar, Jamnagar, Rajkot, Junagarh and Morbi districts) and for Offshore & Onshore Industries (Graphics Attached):

- Total suspension of fishing operations over
 - eastcentral and adjoining westcentral Arabian Sea till 15th June.
 - north and adjoining central Arabian Sea during 12th -15th June
- Fishermen are advised not to venture into:
 - \circ Central Arabian Sea till 15thJune.
 - North Arabian Sea during $12^{th} 15^{th}$ June.
- > Those out at sea are advised to return to coast.
- > Judicious regulation of offshore and onshore activities.
- ➢ Mobilise evacuation from coastal areas.
- > Judicious regulation of rail and road traffic.
- > People in affected areas to remain indoors.
- Movement in motor boats and small ships all & off these coasts to be avoided.


The systems are under continuous surveillance and the next message will be issued at 1730 hours IST of 11th June, 2023.

(Ananda K. Das) Scientist F, Cyclone Warning Division, New Delhi

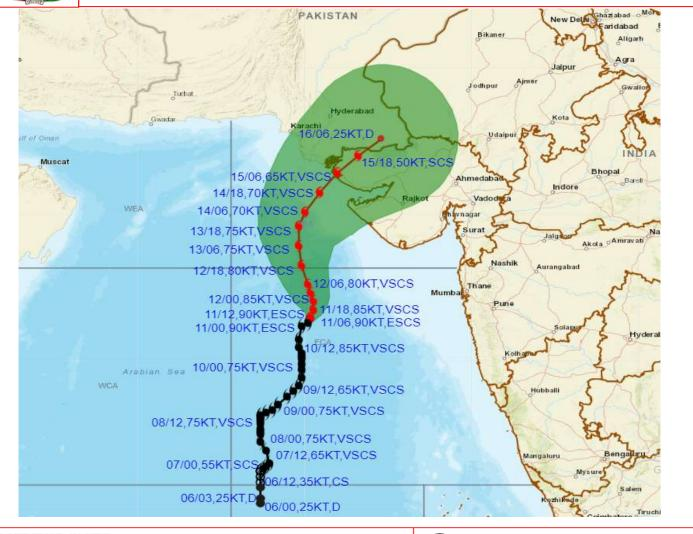
Copy to: ACWC Kolkata/ ACWC Chennai/ CWC Bhubaneswar/CWCVisakhapatnam/CWC Ahmedabad/ MO Port Blair/MC Raipur/MC Bhopal/MC Hyderabad/RMC Nagpur

LEGEND: Heavy Rainfall: 64.5 to 115.5mm, Very Heavy Rainfall: 115.6 to 204.4mm Most Places: more than 76% of total stations, Isolated Places: Less than 25% of total

NAT - PRIME OF THE INC, THE TENP HER OF MARLIN, SEA



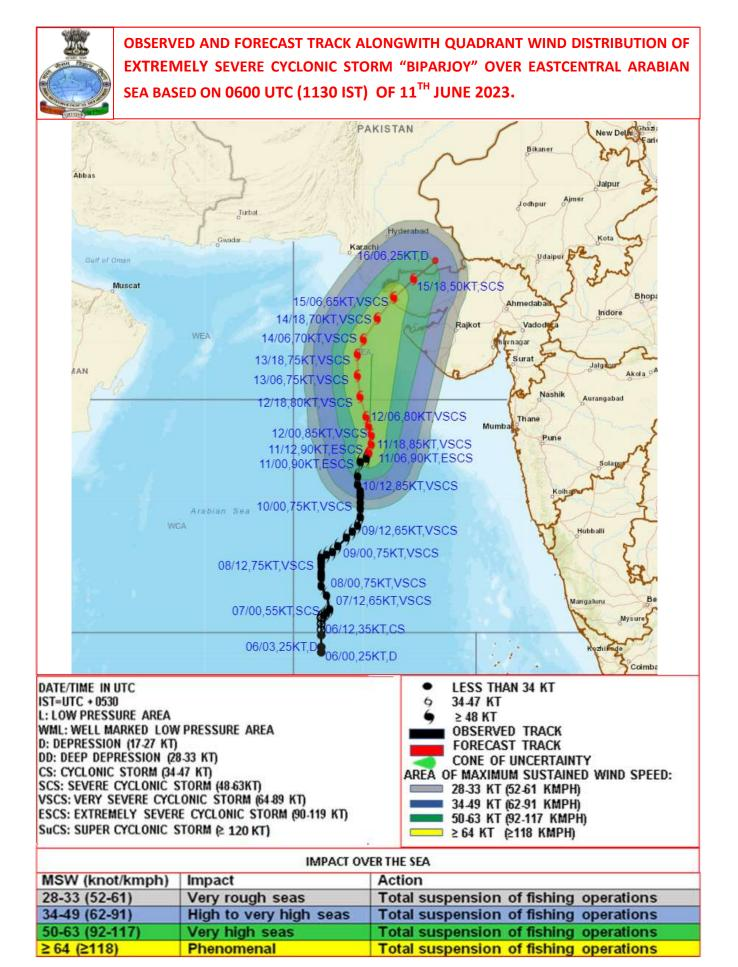
OBSERVED AND FORECAST TRACK ALONGWITH CONE OF UNCERTAINITY OF EXTREMELY SEVERE CYCLONIC STORM "BIPARJOY" OVER EASTCENTRAL ARABIAN SEA BASED ON 0600 UTC (1130 IST) OF 11TH JUNE 2023.

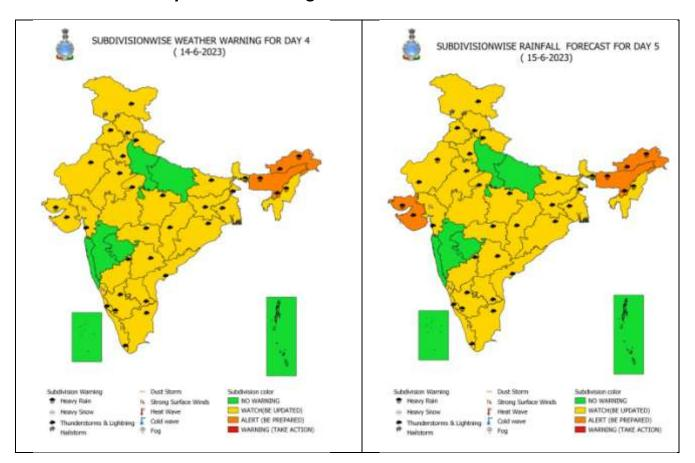


DATE/TIME IN UTC IST=UTC + 0530 L: LOW PRESSURE AREA WML: WELL MARKED LOW PRESSURE AREA D: DEPRESSION (17-27 KT) DD: DEEP DEPRESSION (28-33 KT) CS: CYCLONIC STORM (34-47 KT) SCS: SEVERE CYCLONIC STORM (48-63KT) VSCS: VERY SEVERE CYCLONIC STORM (64-89 KT) ESCS: EXTREMELY SEVERE CYCLONIC STORM (90-119 KT) SuCS: SUPER CYCLONIC STORM (€ 120 KT)

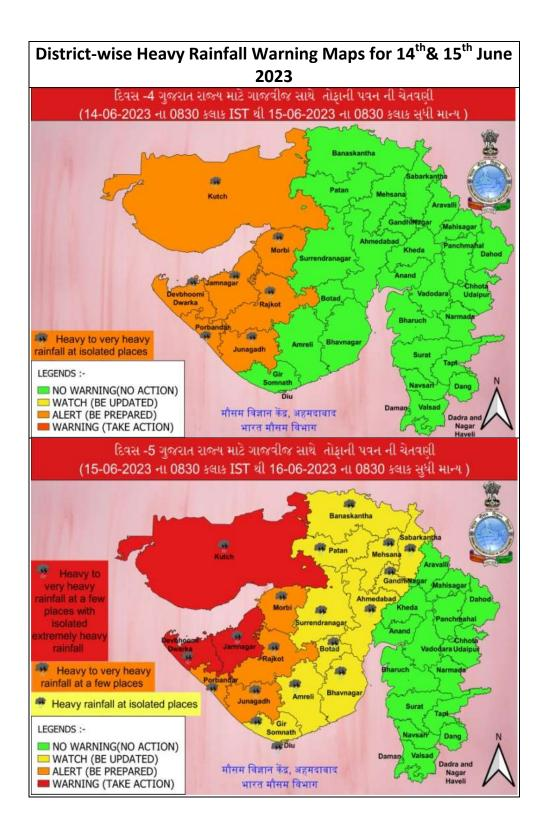


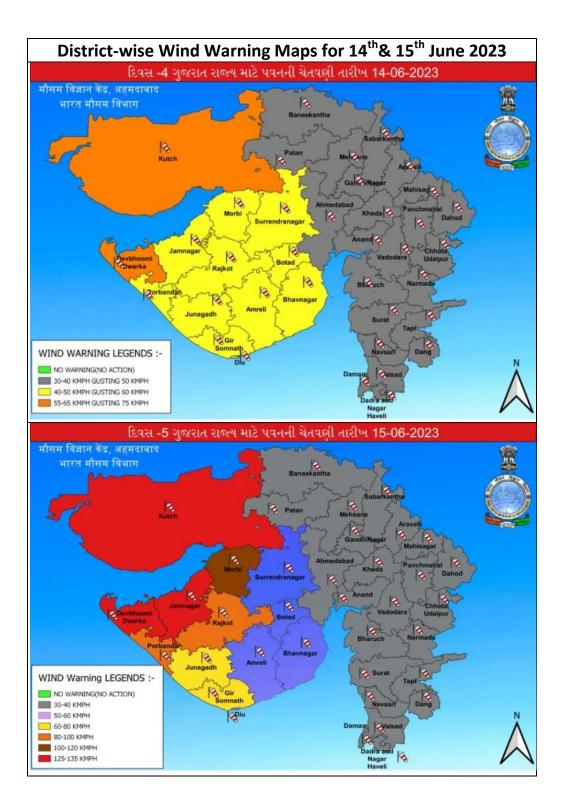
Forecast		DISTANCE(KM) AND DIRECTION FROM STATIONS					
Date and Time	PORBANDAR	BOMBAY / COLABA	GOA/PANJIM	KARACHI AIRPORT	MASIRAH		
12.06.23/0600	330, SW	560, W	800, NW	610, S	920, E		
13.06.23/0600	260, WSW	620, WNW	910, NW	450, S	880, E		
14.06.23/0600	220, W	660, WNW	990, NW	320, S	910, E		
15.06.23/0600	230, NNW	670, NW	1040, NNW	230, SE	1050, ENE		
16.06.23/0600	330, N	690, NNW	1080, NNW	300, E	1230, ENE		

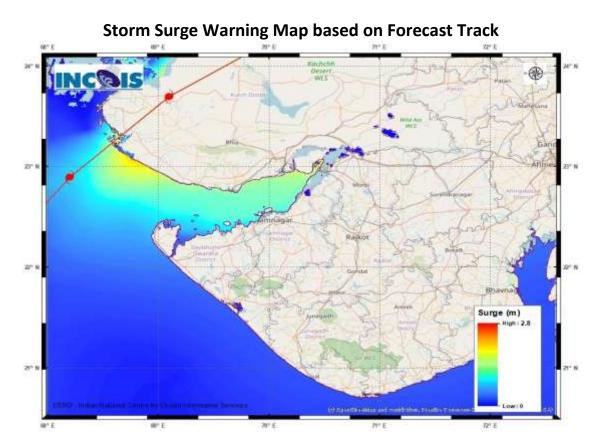




Heavy Rainfall Warning for 14th& 15th June 2023







Astronomical Tide on 15 th June 2023						
Station	Time (IST)	Height (m)				
Porbandar	09:37	2.61				
Navlakhi	13:38	7.54				
OKHA	11:36	3.74				
DEENDAYAL PORT (KANDLA)	13:02	6.79				

